A Preliminary Hydrogeologic Assessment of the McNairy Aquifer in Marshall and Calloway Counties, May through Paul Edwin Potter Kentucky

Summer Internship

Geologica Survey





Intern: Maxwell Mickelson | Mentor: Glynn Beck

Introduction

The goal of this project is to use Kentucky Water Well Completion Records from the Kentucky Groundwater Data Repository to begin a hydrogeologic assessment of the McNairy aquifer in Marshall and Calloway Counties (Fig. 1). The McNairy aquifer is a semi-consolidated to unconsolidated sand (Fig. 2) and is part of the Mississippi embayment aquifer system (Fig. 3).

The McNairy is a confined aquifer but has a recharge zone along the eastern portion of Marshall and Calloway Counties.

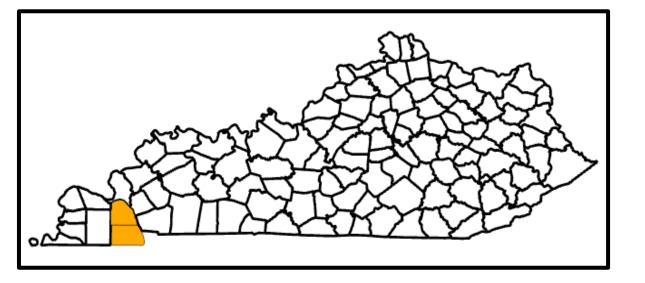


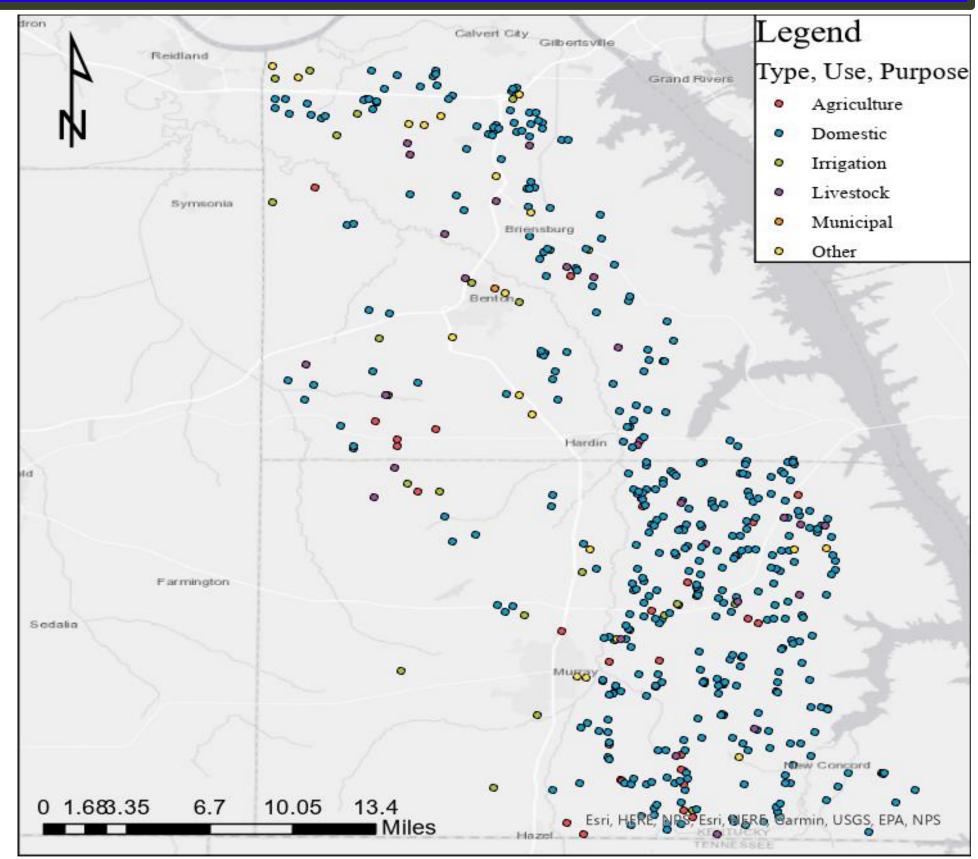
Figure 1. The location of Marshall and Calloway Counties, KY.



Figure 2. An exposure of the McNairy aquifer in southern Calloway County, KY.

Five hundred six water wells were identified to be in the McNairy aquifer. The water well completion reports used to make these identifications were recorded using reported data, or soft data. The legitimacy of this data is dependent upon the driller's observations being correct and accurate. Selected water well types ranged from domestic, irrigation, municipal, and agricultural. The well point map (Fig. 6) shows the varying colors of the well points indicating the well's use or purpose. A contour map of groundwater elevation in Marshall and Calloway Counties (Fig. 7) was created from the same well points and their respective groundwater elevation values. The map indicates groundwater elevation generally decreases to the west and southwest. A structure map of the McNairy elevation created from lithologic data (Fig. 8) shows that the aquifer locally

Results



Methods

Reported water well data from Kentucky Water Well Completion Reports (Fig. 4) submitted by Kentucky Certified Water Well Driller's from 1985 to present were used as follows.

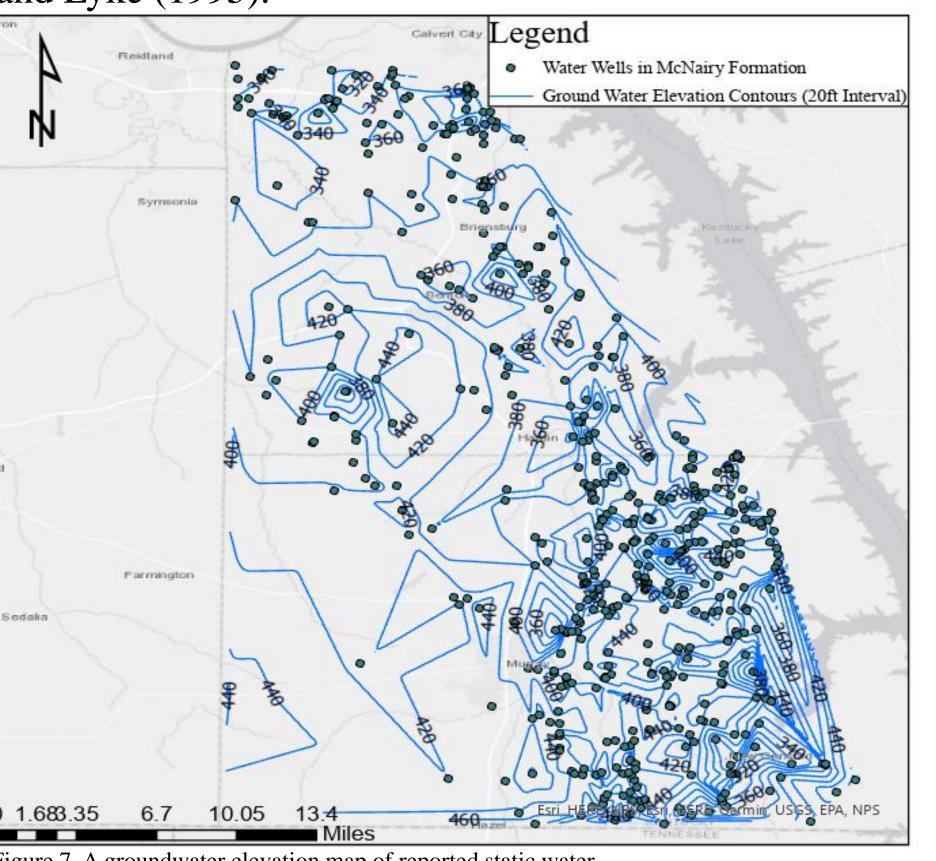
- 1) All existing water well data for Marshall and Calloway Counties were downloaded from the Kentucky Groundwater Data Repository website.
- 2) Wells were filtered to remove all monitoring wells, unknown wells, and those wells without completion reports.
- 3) Wells were plotted using ArcGIS Pro.
- 4) Existing structure and isopach maps of the Midway confining unit and McNairy aquifer (Fig. 5), respectively, were used as guides to aid in identifying water wells completed in the McNairy aquifer.
- 5) An Excel spreadsheet, well construction and lithologic database were populated with completion record data.
- 6) ArcGIS Pro was used to create a groundwater elevation contour map and a structure map of the McNairy aquifer.
- 7) Select wells were chosen to verify surface elevation data recorded in completion reports.

System	Series	Geologic unit					-	General	Hydrogeologic	KENTICKY WATER WELL RECORD Presse red al instructions prior to considering the form. Do not write in shared area. The oppied copy of this form must be advanted write 30 days of well considered area. The Manual Records and Envergnments Predection 28:00 for days of the form Gravedwater Burych, 14 Relify Road, Frankon, KY 40001. Telephone 1920 566-0410. (TYPPE OR PRINT CLEARLY) () GENERAL INFORMATION: Way Frank To Sacco Seed Te.c.
		Illinois		Kentucky		Tennessee		lithology	unit'	Under Martine War Frank Work Frank Darris Protein 1 Marine Date Received UDEK Marines From 1 (270) 435-4091 DEC 2
Qua- ternary	Holocene and Pleistocene	a	Alluvium nd terrace deposits	terrace and loess and loess			Sand, gravel, and loess	Mississippi River Valley alluvial aquifer	Naling Address () Serris as control address () Serris and () Serris address () Serris and () Serris address () S	
Tertiary					Jackson Formation		Jackson Formation	Sand, silt, and clay	Upper Claiborne	Bian Ditter: 5 2 2 2 2 2 2 2 2 2 2 2 2 2 2 2 2 2 2
			9		Cockfield Formation	4	Cockfield Formation		aquifer	Surface El.: 560 n. Total Depth: 550 n. Depth: 550 n. Bendin Statesian Welt: (jui)
	Eocene			Claiborne Group	Cook Mountian Formation	he Group	Cook Mountain Formation	Clay and silt	Middle Claiborne confining unit	In WATER CILICITY: Well Disinferent: Tree ATTA Well work () purport () bailed (1) blown () net purped, for anout: I anout: I anout: I anout of Work () mm, () mm, () mm, () anout at S.P. per for the () hm () for () information before manipulation () hm () constants () constan
					Sparta Sand	Claiborne	Memphis		Middle Claiborne aquifer	Appearance: Other Other Sampling Data Server and describe the server and descr
					Tallahatta Formation		Sand		Lower	m WELL COMPLETION: Pert Botow Suraze Hole Form Table Using funds Casing Type Installed by: () Jet Honeyo Form Table Using the Casing Type Installed by: () Jet Honeyo Table Using the Casing Type Installed by: () Jet Honeyo Table Using the Casing Type Installed by: () Jet Honeyo Table Using the Casing Type Installed by: () Jet Honeyo Table Using the Casing Type Installed by: () Jet Honeyo Table Using the Casing Type Installed by: () Jet Honeyo Table Using the Casing Type Installed by: () Jet Honeyo () Jet Honeyoo () Jet Honeyo () Jet Honeyoo ()
		Wilcox Formation			Wilcox Formation		Flour Island Formation	Sand and minor clay, Some lignite	Claiborne- upper Wilcox aquifer	Other 0: Other Casing joint: us LITHOLOGIC LOG: (X) Glund () Treaded () Waished () No. Joint () Closed () Waished () No. Joint () The control of
				F			Fort Pillow Sand		Middle Wilcox aquifer	Was a pitters adaptor institute?" (1) yes X to 70 Jan Job Lawy Berk / Ching Borner or Caship Performing: a papication of the state of t
	Paleocene						Old Breastworks Formation		Lower Wilcox aquifer	1900 Solo States 1900 550 872 Anthony gravel AI 110376 1910 550 872 Anthony gravel related AI: 11025
		Midway Group	Porters Creek Clay	Midway Group	Porters Creek Clay	Creek ≥o	Porters Creek Clay	Clay and minor sand	Midway confining unit	UN COMMENTS: UN APPRICATION: The work described above war good and/or ny approximation, and its report is true and correct to the best of my taken NOTE: The water wall attive in and responding to example and good and good access good access and access to the best of my taken way pays of the control water prime a form: The good access and the prime access and the control of the second access and the prime access and the prima access and the pr
		M	Clayton Formation	Mig	Clayton Formation	Mig	Clayton Formation			A light of the one of the second seco
Creta-	Upper	McNairy Sand		Mo	McNairy Sand		cNairy Sand	Sand	McNairy- Nacatoch aquifer	
ceous	opper	Nacatoch Sand		Nad	Nacatoch Sand		catoch Sand			Figure 4. An example of a



Report.

dips to the west and southwest as published in Lloyd and Lyke (1995).



igure 7. A groundwater elevation map of reported static water level measurements. Contour interval is 20ft.

Conclusions

Reported data from Kentucky Water Well Completion Reports were successfully used to identify water wells completed in the McNairy aquifer in Calloway and Marshall Counties. In addition, two databases were generated. One groundwater elevation contour map and one structure map of the top of the McNairy aquifer were created. Future hydrogeologic work related to the McNairy aquifer can be continued based on the work completed during this internship.

Figure 6. Water wells identified to be completed in the McNairy aquifer. Varying colors represent well's type, use, or purpose.

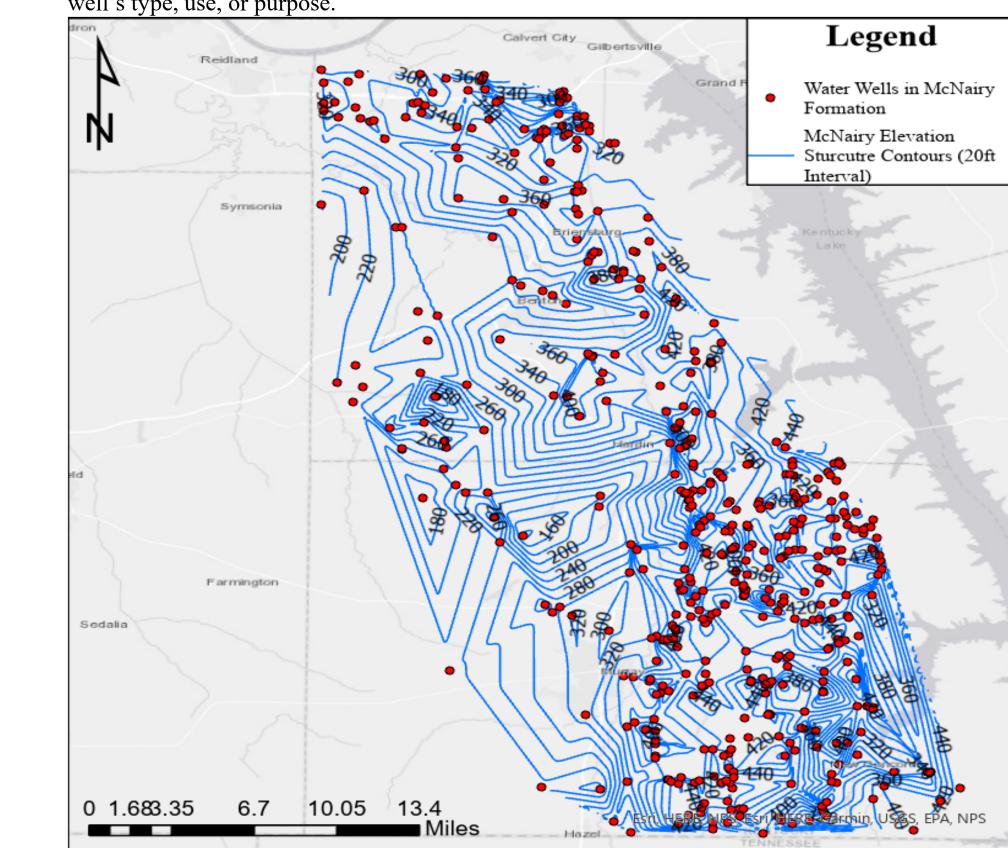


Figure 8. A structure map of the top of the McNairy aquifer based on reported lithologic data Contour interval is 20ft

References

Davis, R.W., Lambert, T.W., and Hansen, A.J., 1973, Subsurface geology and ground-water resources of the Jackson Purchase Region, Kentucky: U.S. Geological Survey Water-Supply Paper 1987, 66 p.

Figure 3. The hydrogeologic units of the Mississippi embayment aquifer system (Lloyd and Lyke, 1995).

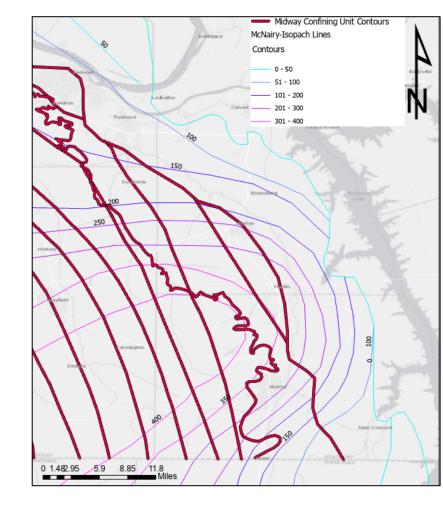


Figure 5. The Midway confining unit structure map (red) and the McNairy isopach map (varying colors). Modified from MacCary and Lambert (1962), Davis and others (1973), and Lloyd and Lyke (1995).



Figure 9. Static water level data collection using water level meter in Christian County, KY.

Further Research

- Databases created during this internship will be used to:
- 1) Further develop lithologic cross sections,
- 2) Locate wells for synoptic water-level measurements (as seen in Fig. 9) of the McNairy aquifer,
- 3) Potentially locate McNairy aquifer wells to be sampled for groundwater chemistry.

MacCary, L.M. and Lambert, T.W., 1962, Reconnaissance of groundwater resources of the Jackson Purchase Region, Kentucky: U.S. Geological Survey Hydrologic Investigations Atlas HA-13, 9 p.

Lloyd, O.B. and Lyke, W.L., 1995, Ground water atlas of the United States: U.S. Geological Survey Hydrologic Investigations Atlas 730-K, pp. K27-K30.

Acknowledgements

I thank the Kentucky Geological Survey for providing and managing data from the groundwater repository and its several decades worth of water well completion reports. I thank my supervisor Glynn Beck. I also thank Lucas Ruckdeschel for ArcPro technical assistance along the way.